

ASX Announcement (ASX: OBM)

9 October 2020

## Riverina South Maiden Mineral Resource Estimate

#### **HIGHLIGHTS:**

Maiden Inferred Mineral Resource for the Riverina South of:

## 650,000 tonnes @ 2.1 g/t for 43,000 Au ounces

- Mineralisation remains open down dip and along strike
- > Potential for significant resource growth with further extensional drilling
- Drilling has extended the high grade Riverina Main Lode to the south
  - the down plunge and down dip extent of Main Lode remain high priority targets
- Infill and extensional drill program at Riverina South currently being planned
- Potential for new resource to improve the current Riverina mine plan

Ora Banda Mining Limited (ASX: OBM) ("Ora Banda", "Company") is pleased to announce a maiden Mineral Resource of 43,000 Au ounces at its Riverina South Project. The Riverina South Project includes both the Riverina South Extension and the British Lion prospects and is located immediately to the south of Ora Banda's planned Riverina Open Pit which is a key part of the Company's larger Davyhurst Gold Project ("Project").

The Riverina Open Pit has a declared Ore Reserves of 1,400,000 tonnes @ 1.8g/t for 81,000 Au ounces and open pit mining at Riverina is scheduled to commence in October 2020.

Riverina is located 44km from the Davyhurst processing plant.

The maiden Mineral Resource for the Riverina South Project is 650,000 tonnes @ 2.1g/t for 43,000 ounces and includes both an open pit component (includes material constrained within A\$2,400 optimised pit shells with a grade greater than 0.5 g/t Au) and an underground component (includes material that is outside the the A\$2,400 pit shells with a grade greater than 2.0 g/t Au)<sup>1</sup>.

The Company's Mineral Resource statement now stands at **24.3Mt @ 2.3g/t for 2,170k ounces of contained gold.** Full details of the new Resource Estimate are provided in Tables 1 & 2 and Appendix 1 included within.

## **Managing Director Comment**

Ora Banda Managing Director, David Quinlivan, said: "We are pleased to deliver this maiden Mineral Resource Estimate for Riverina South. This area has been targeted as part of our ongoing resource replacement and growth strategy due to its high prospectivity and close proximity to the main Riverina mining area. This is the first step in increasing the potential mine life at Riverina and our program is to now continue with an upgrade to the resource classification and ultimately toward defining the potential of this area to add to the Riverina ore reserve base."

<sup>1</sup> The open pit mineralisation is constrained within an optimised pit shell using a gold price of \$2,400 which demonstrates that there is a reasonable expectation that it will become economic. The Company's choice of AUD\$2,400 is to maintain consistency with recent previously reported open pit resources.



The initial Riverina South Mineral Resource follows a recently completed RC drilling program (101 holes, 10,983m) at the Riverina South Extension and British Lion prospects. The drilling was completed at a nominal 25 metre hole spacing and either a 40m or 80m drill section spacing. The program has been engineered to deliver an initial inferred resource.

Drilling was focussed immediately south of the planned Riverina Open Pit, connecting with existing drilling, and further south at British Lion prospect. Between these two areas is a significant (300m) prospective corridor which has very limited drilling (Figure 6). Significantly, the high-grade Riverina Main lodes continue into the Riverina South area, though it appears to be offset to the east, possibly by NE trending faults. This is significant because it suggests there is potential to add to the high grade underground resource at Riverina of 728,000 tonnes @ 5.9g/t for 139,000 ounces.

The Riverina South Mineral Resource is open at depth and to the south. Additional infill and extensional drilling will be targeted at bringing the existing resource areas to an Indicated classification, as well as define extensions including those at depth. The Company intends to continue exploration further to the south, at depth and out to the east where the Sunraysia trend is present. The Sunraysia Trends host the Silver Tongue (174Kt @ 2.5g/t for 14,000 ounces) and Forehand (822Kt @ 1.8g/t for 48,000 ounces) deposits.

The Riverina South Open Pit Mineral Resource is reported from the resource model within a A\$2,400<sup>2</sup> optimised pit shell to maintain consistency with previously announced open pit resources.

2 The open pit mineralisation is constrained within an optimised pit shell using a gold price of \$2,400 which demonstrates that there is a reasonable expectation that it will become economic. The Company's choice of AUD\$2,400 is to maintain consistency with recent previously reported open pit resources.

TABLE 1 – RIVERINA SOUTH MINERAL RESOURCE STATEMENT

PROJECT	MEASURED		INDICATED		INFERRED		TOTAL MATERIAL		
	('000t)	(g/t Au)	('000t)	(g/t Au)	('000t)	(g/t Au)	('000t)	(g/t Au)	('000oz.)
Riverina South - Open Pit <sup>1</sup>	-	-	-	-	523	1.8	523	1.8	30
Riverina South - Underground	-	-	ı	-	122	3.3	122	3.3	13
COMBINED TOTAL	•	-	-	-	645	2.1	645	2.1	43

The Riverina Routh Mineral Resource Estimate is reported from the Ordinary Kriged Resource Model within a A\$2,400/oz pit shell above 0.5 g/t
Au cut-off grade. Underground is reported from the same Ordinary Kriged Resource Model below the same A\$2,400/oz pit shell and above 2.0
g/t Au cut-off grade.

TABLE 2 – OBM MINERAL RESOURCE STATEMENT

PROJECT	MEASURED		INDICATED		INFERRED		TOTAL MATERIAL		
PROJECT	('000t)	(g/t Au)	('000t)	(g/t Au)	('000t)	(g/t Au)	('000t)	(g/t Au)	('000oz.)
Davyhurst Total	300	2.7	15,800	2.5	8,000	2.8	24,000	2.6	2,030
Mount Ida Total	-	-	140	18.6	180	10	320	13.8	140
Combined Total	300	2.7	15,900	2.6	8,200	3.0	24,300	2.8	2,170

Values in the above table have been rounded. Refer to Appendix 1 for a full Resource table



This announcement was authorised for release to the ASX by David Quinlivan, Managing Director. For further information about Ora Banda Mining Ltd and its projects please visit the Company's website at <a href="https://www.orabandamining.com.au">www.orabandamining.com.au</a>.

## **Investor & Media Queries:**

David Quinlivan
Managing Director
+61 8 6365 4548
info@orabandamining.com.au



Pursuant to ASX listing rule 5.8, and in addition to the information contained in Appendix 3, the Company provides the following in respect of the 2019 Riverina Resource update:

#### OVERVIEW OF THE RIVERINA SOUTH DEPOSIT

The Riverina South prospect covers an approximately 1km long prospective corridor immediately along strike to the south of the Riverina deposit, and is host to numerous historic gold workings (Figure 1). It had been sparsely drilled but returned several encouraging drill intercepts from previous operators in the 1980's – 2000's. Prior to 2020, an exclusion zone covering the Riverina Homestead was in place that prevented drill testing of the target. This was lifted in April 2020, allowing the full length of the Riverina South target to be tested by drilling. The recent drilling by OBM is the first along the corridor (within the exclusion zone) since 2000.

#### GEOLOGY AND GEOLOGICAL INTERPRETATION

As with Riverina, mafic and ultramafic extrusive volcanics and volcanogenic sedimentary lithologies (wacke, siltstone, shales) are found in the Riverina South resource area. They have been altered to amphibolite grade metamorphism and the sediments comprise schist and mylonite. The mine sequence dips sub-vertically to the east and lies within the limb of an overturned fold with vergence relationships indicating a synformal closure to the east.

The metabasalt comprises mineral assemblages of hornblende-biotite-feldspar and bleached patches, possibly sericite, that may have been feldspar phenocrysts. Subsequent retrograde alteration of the metabasalt has produced mineral assemblages of actinolite-chlorite +/- biotite +/- sericite. Mylonite zones occur near the contact with sediments and ultramafic.

Ultramafic units to the west of the deposit are altered komatiites; they are highly deformed and comprise mineral assemblages of chlorite-actinolite-talc-carbonate and chlorite-anthophyllite-carbonate +/- tremolite.

The sediments are extremely altered and occur as felsic schists and mylonite. The Riverina meta-sediments are frequently fresh host rocks for mineralisation for the footwall lodes within boudinaged and folded quartz veins parallel with schistose fabrics, emplaced during ductile deformation.

Post-mineralisation pegmatite dykes form an ESE-trending dyke swarm that cross-cut all lithologies. Brittle faults sometimes occur along the dykes and sinistral strike slip offsets along these faults were recorded in the underground mine. Dykes can be up to 10 metres wide but are commonly <1m.

#### Structure

Subvertical faults subparallel to the Main Riverina Lode have been mapped from underground, they intersect the lodes at low angles (<10°), they are highly foliated and 2-3 metres wide with fault gouge in localised areas.

Cross faults strike NW-SE and dip 28° to 48° NE. From underground mapping on the 3-Level at the Riverina mine, they exhibit a sinistral sense of movement, have a displacement of 5 to 8m and likely extend into the Murchison and Reggie Lodes. The fault structures tend to be 0.5 to 1.0 metres in true width with internal brecciation bleaching and quartz veining. Similar faults are inferred to exist in the Riverina South area.

#### Alteration & Mineralisation

The Riverina South Deposit is classified as a structurally controlled lode deposit, with the highest-grade and most persistent "shoots" of gold mineralisation associated with quartz veining, veinlet arrays and associated silicification. In mineralised zones, quartz veins are surrounded by visible wall-rock alteration haloes typically <5 metres wide, which are relatively small. Depending on vein density and silicification intensity, the alteration



haloes may overlap or, where the veins are more widely spaced, the haloes may be separated by unaltered country rock. The common mineralisation assemblage is silica-sericite-pyrite-arsenopyrite (with pale green sericite).

Dominant sulphide minerals include pyrrhotite and pyrite, with pyrrhotite often replacing pyrite. Arsenopyrite has been observed in localised areas in the highest gold grade intervals. It is also present in areas where a strong penetrative deformation fabric occurs, like ultramafic schist where no gold mineralisation is present. Euhedral sulphides commonly occur on the rims of quartz veins. Sulphide abundance is relatively low and ranges from trace to 1% but mostly 0.5%. Massive diagenetic pyrite (with occasional replacement of pyrite by pyrrhotite), occur in graphitic pyritic shale units that are between 0.2 to 4 metres thick. Shales with massive pyrite layers are commonly altered and mineralised.

#### Weathering

A deep weathering profile exists at Riverina South. Weathering increases significantly within shear zones and reaches depths of 110m in the north of the deposit and 40 to 60m on the flanks of the main shear structures.

## DRILLING AND SAMPLING, AND SAMPLE ANALYSIS TECHNIQUES

Resource definition drilling at Riverina has been ongoing since 1984 and completed by numerous operators. Table 1 shows the drilling by operator. All RC and diamond drilling at the deposit is deemed suitable for resource estimation purposes. In most cases drilling by early operators (pre 2000) is well documented and to industry standards of the time.

Table 2 Historical Riverina Drilling by Operator

COMPANIV	DEDIOD	R	С	RAB		
COMPANY	PERIOD	NUMBER	METRES	NUMBER	METRES	
RIVERINA GOLD	1985 to 1986	17	1053			
AZTEC	1986 to 1986			13	390	
MALANTI	1996 to 1999	12	617			
BARRA RESOURCES	2000	10	1001			
RIVERINA RESOURCES	2006 to 2007	3	148	5	147	
MONARCH GOLD	2007			12	548	
EASTERN GOLDFIELDS	2017	1	114			
ORA BANDA MINING	2020	101	10983			
	•	144	13,916	30	1,085	

Most historical drilling is centred around British Lion. Early RC holes were drilled to follow up gold intercepts in RAB drilling. Drill spacing it the better drilled portions of the deposit are at a nominal 25mE x 40mN grid, remaining areas are at 25mE x 80mN spacing. The majority of holes are inclined at -60° to the west and some at -60° to the east. Ore zones are approximately N-S striking and sub-vertical to steep east dipping. The majority of holes (drilled to the west) are therefore near-optimally oriented to minimise any sample bias due to drill orientation.

Early holes by Riverina Gold and Malanti were not surveyed down hole but collars were surveyed in the Riverina Mine local grid. Later drilling was surveyed down hole by Electronic Multishot (Monarch), gyro and single shot (Riverina Resources) and reflex digital downhole camera (EGS/OBM). Collars were surveyed by DGPS (Riverina Resources) and RTKGPS (Monarch, EGS/OBM). Collars drilled by Barra Resources were picked up by the nearby First Hit Mine Surveyor. Barra Resources holes were downhole surveyed by the drilling company.



No sample recovery information is available for historical drilling. OBM RC drill sample recovery is monitored and visually checked for recovery, moisture and contamination. RC sample weights were recorded at the laboratory and monitored.

#### Sample Analysis Method

For historic operators, RC samples were generally collected from a cyclone and further split to produce a sample of around 3 kg weight. Core was sampled to geological intervals by an unknown sample method. Samples were sent to accredited laboratories for gold analysis. Early samples from drilling by Riverina Gold and Riverina Gold Mines was assayed by Aqua Regia method using a 25 g charge. All samples from subsequent drilling (Barra, Riverina Resources, Monarch & EGS) were by Fire Assay using a 40g or 50g charge. RC samples from OBM drilling were submitted as individual 1 m samples taken onsite from the rig cone splitter. Recent OBM drill samples were crushed to a nominal 3mm, split to 500 grams and analysed by Photon Assay method at MinAnalytical in Kalgoorlie. 4m composite samples with gold values greater than 0.2 g/t Au were re-sampled as 1m split samples and submitted to the lab for Photon Assay analysis.

#### **ESTIMATION METHODOLOGY**

Ordinary Kriging (OK) was used for the Riverina South Mineral Resource Estimation. Ore zones were defined on section by digitising strings to enclose areas of gold mineralisation and guided by presence and abundance of alteration, sulphides and veining and structural data. A cut-off grade of 0.5 g/t was used to separate ore and waste and a minimum downhole width of 2 m was employed. Wireframes were created from the string interpretations.

Raw assays were analysed and a 1 metre downhole composite length was chosen based on the abundance of 1 metre RC samples and the sometimes narrow nature of the modelled ore zones. Raw assay samples were composited in Micromine prior to estimation. Samples were assigned to the mineralisation wireframe they fall within. Downhole compositing was completed for each hole, the compositing starting from the point where the hole enters the wireframe. A minimum composite length of 0.75 x Composite Length was adopted. Any composite >= 0.75 m was accepted and any residuals (<0.25 m) were added to the last interval. Only composite samples within wireframed mineralisation domains were used in the estimation.

Top cuts were applied on the domain by domain basis. Selected domains with high variability and high maximum grades were selected for top cutting to reduce the influence of the high grade composites. In total 5 composites were top-cut out of 2525 (0.2%). Top-cuts affected only three mineralised lodes and were set to 20g/t.

In order to check the validity of the interpreted boundaries, contact analysis plots were completed for selected domains. Domain/waste boundaries were treated as hard boundaries and for estimation purposes the mineralised domains were not separated into oxide, transitional and fresh sub domains.

Variography, to determine the spatial continuity, was applied to gold composites using SupervisorTM software. A normal scores (gaussian) transform was used to model the spatial structure before back transforming into real space. A shallow (30o) southerly plunge was established, similar to all mineralised lodes at Riverina.

Oxidation was applied based in DTM surfaces defined from geological drill logs. To date, there have been no density measurements taken from drilling at Riverina South. Density values established from drilling at Riverina deposit, just to the north, have been adopted for the Riverina South deposit. Values were applied according to oxidation state; 1.9 t/m3 (oxide), 2.5t/m3 (transitional) and 2.9 t/m3 (fresh).



Other than historic gold workings, there has been no mining at Riverina South. Surface topography was established by a post mining survey of Riverina area completed by Monarch Gold in 2008. There has been no mining in the Riverina area since 2008.

#### CRITERIA USED FOR CLASSIFICATION

Classification attempts to categorise areas of the block model to reflect confidence in the geological framework and estimation quality. Due to the relatively low drill density the entire Riverina South estimation is classified as inferred. Follow up infill drilling will allow portions of the resource to attain a higher classification at some point in the future.

#### **CUT-OFF GRADES**

The portion of the Mineral Resource within the \$2400 pit shell was reported using a cut-off grade of 0.5 g/t and is based on the constraints used to wireframe the mineralisation.

The portions of the Mineral Resource that exists below the pit shell was reported using a 2 g/t cut-off grade, being an approximate estimate of the incremental cut-off for narrow vein underground open stoping.

#### **MODIFYING FACTORS**

Reasonable prospects for eventual economic extraction for the Riverina Mineral Resource update was confirmed by applying the conceptual \$2,400 pit shell which was generated using the Mineral Resource block model as described above.

A possible economic mining volume was determined from the Measured, Indicated and Inferred material within the unconstrained Mineral Resource. Pit slopes used in the conceptual optimisation were based on typical slope parameters used in the Western Australian goldfields for oxide, transition and fresh respectively.

Allowance was made for in-pit ramps.

Assumed mining costs were applied on a progressive bench by bench basis using contractor supplied budget quotations for the Davyhurst project received in October 2018 for the Davyhurst project area. The average mining costs for the pit shell was estimated to be \$4.1 per tonne of material mined.

The conceptual combined processing and administration cost applied was \$30 per tonne processed. A dilution factor of 15% and mining recovery of 95% was applied to define the potential economic mining volume within the pit shell.

With the exception of the underground cut-off as mentioned above, no modifying factors were applied to the underground portion of the Mineral Resource.



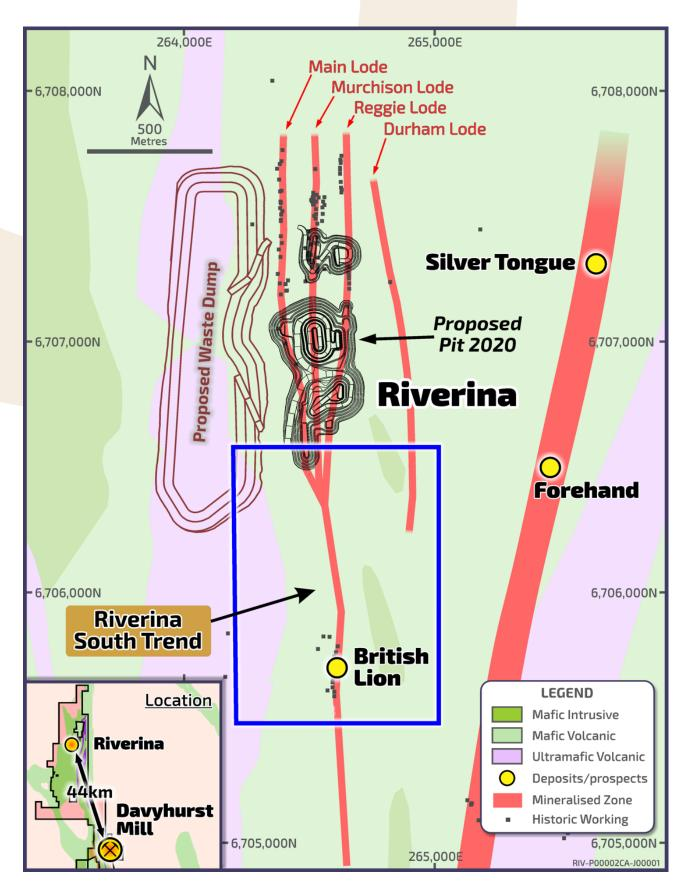


Figure 1 – Riverina overview plan showing mineralised lodes within Riverina South and historic workings.



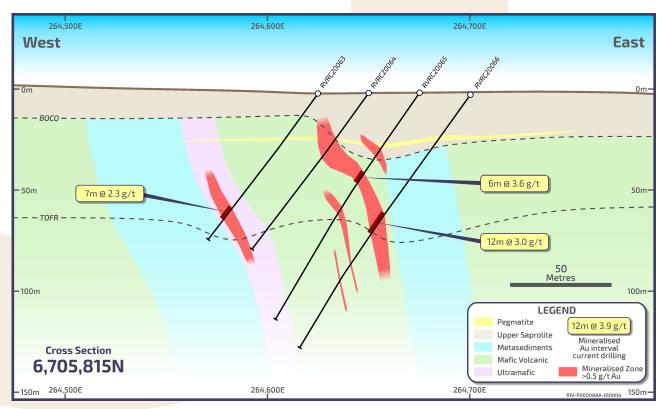


Figure 2 Riverina South Cross Section showing recently reported drilling

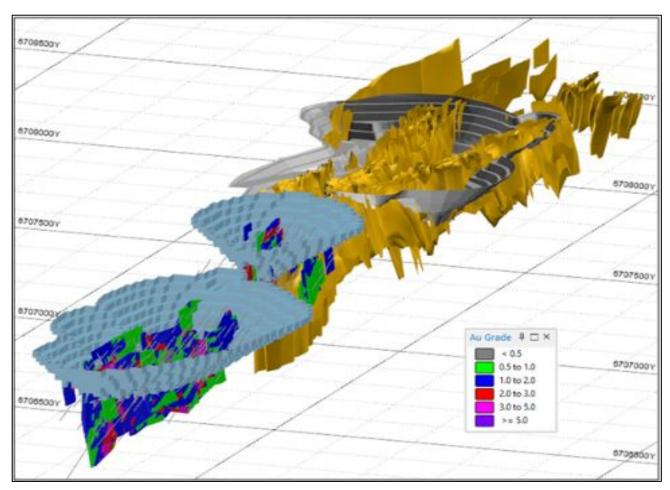


Figure 3 Oblique View looking North West - Riverina South & British Lion (blue) and the main Riverina resource (gold) and proposed open pit (grey)



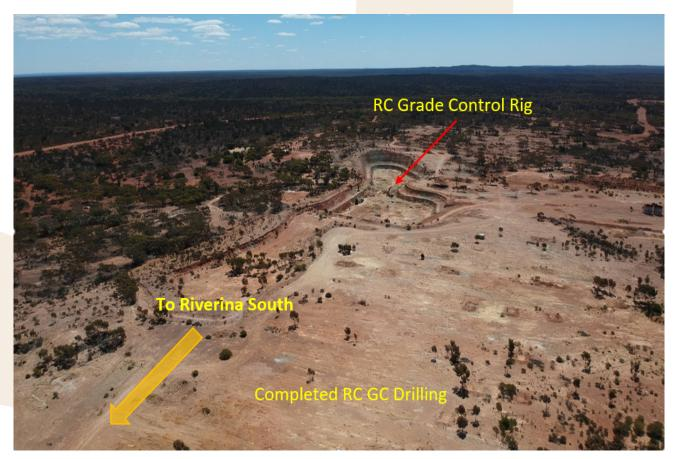


Figure 4 Oblique View of Riverina Open Pit area looking North - North West

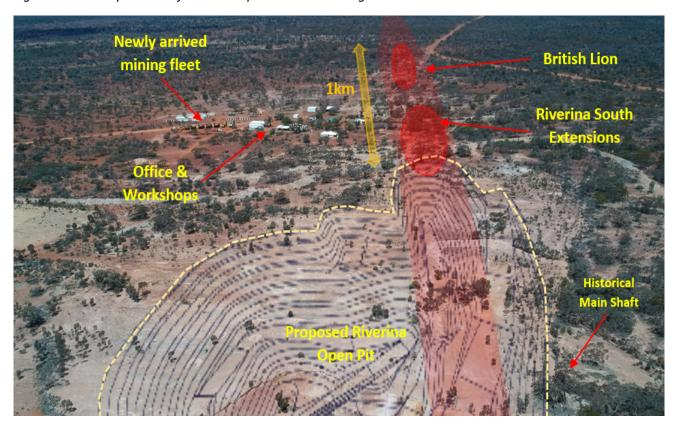


Figure 5 Oblique View looking South, showing Riverina south and British Lion in relation to proposed open pit and infrastructure



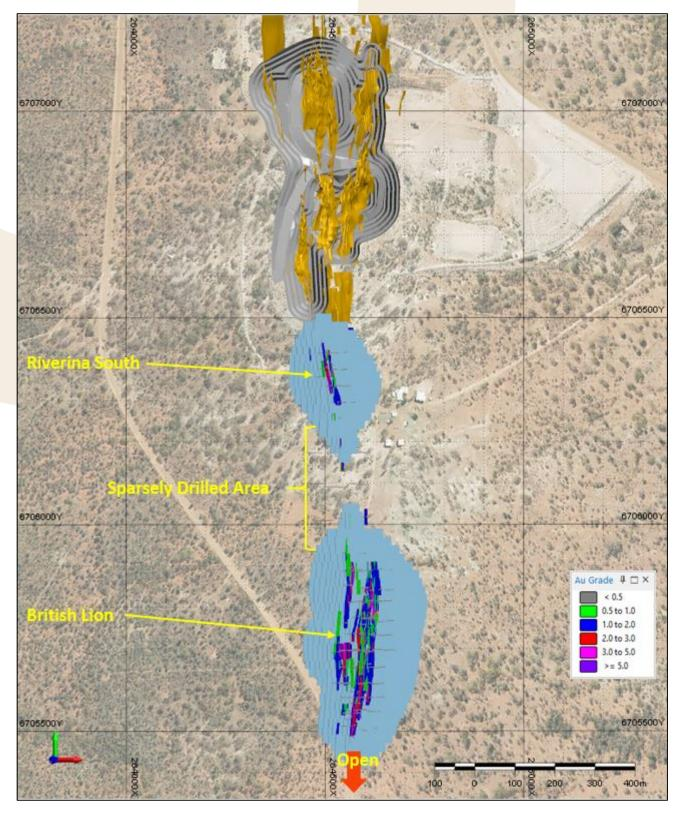


Figure 6 Plan View – Resource area showing resource blocks and \$2,400 constraint shell



## **Competent Persons Statement**

The information in this announcement that relates to exploration results, and the Riverina, Riverina South, Waihi, Golden Eagle, Callion, Sand King and Missouri Mineral Resources is based on information compiled under the supervision of Mr Andrew Czerw, an employee of Ora Banda Mining Limited, who is Member of the Australian Institute of Mining and Metallurgy. Mr Czerw has sufficient experience which is relevant to the style of mineralisation and type of deposit under consideration and to the activity which he is undertaking to qualify as a Competent Person as defined in the 2012 Edition of the 'Australasian Code for Reporting of Exploration Results, Mineral Resources and Ore Reserves'. Mr Czerw consents to the inclusion in the report of the matters based on his information in the form and context in which it appears.

Sand King, Missouri, Riverina, Riverina South, Waihi, Golden Eagle and Callion Mineral Resources are reported in accordance with the JORC 2012 code. The Company confirms that it is not aware of any new information or data that materially affects the information included in the original market announcements dated 15 December 2016 (Missouri) and 3 January 2017 (Sand King), 2 December 2019 (Riverina), 4 February 2020 (Waihi), 8 April 2020 (Golden Eagle), 15 May 2020 (Callion) and restated in market announcement "Davyhurst Gold Project - Ore Reserve Update" dated 26 May 2020.

Mineral Resources other than Sand King, Missouri, Riverina, Waihi, Golden Eagle and Callion were first reported in accordance with the JORC 2004 code in Swan Gold Mining Limited Prospectus released to the market on 13 February 2013. Mineral Resources other than Riverina, Waihi, Golden Eagle, Callion, Sand King and Missouri have not been updated to comply with JORC Code 2012 on the basis that the information has not materially changed since it was first reported.

#### **Forward-looking Statements**

This Announcement contains forward-looking statements which may be identified by words such as "believes", "estimates", "expects', "intends", "may", "will", "would", "could", or "should" and other similar words that involve risks and uncertainties. These statements are based on an assessment of present economic and operating conditions, and on a number of assumptions regarding future events and actions that, as at the date of this Announcement, are expected to take place.

Such forward-looking statements are not guarantees of future performance and involve known and unknown risks, uncertainties, assumptions and other important factors, many of which are beyond the control of the Company, the Directors and management of the Company. These and other factors could cause actual results to differ materially from those expressed in any forward-looking statements.

The Company has no intention to update or revise forward-looking statements, or to publish prospective financial information in the future, regardless of whether new information, future events or any other factors affect the information contained in this Announcement, except where required by law.

The Company cannot and does not give assurances that the results, performance or achievements expressed or implied in the forward-looking statements contained in this Announcement will actually occur and investors are cautioned not to place undue reliance on these forward-looking statements.



## Appendix 1 – Mineral Resource & Ore ReserveTable

## Mineral Resource Table

PROJECT			MEAS	URED	INDIC	ATED	INFE	RRED	TO	TAL MATER	IAL
PROJECT	C	Cut-Off	('000t)	(g/t Au)	('000oz.)						
GOLDEN EAGLE		2.0	-	-	247	4.1	146	3.4	393	3.9	49
LIGHTS OF ISRAEL		3.0	-	-	74	4.3	180	4.2	254	4.2	34
MAKAI SHOOT		1.0	-	-	1,985	2.0	153	1.7	2,138	2.0	137
C	Open Pit	0.5	-	-	1,948	2.4	131	2.9	2,079	2.4	159
WAIHI Under	rground	2.0	-	-	188	3.7	195	4.0	383	3.8	47
	TOTAL		-	-	2,136	2.5	326	3.5	2,462	2.6	206
Central Davyhurst Sub	total			-	4,442	2.4	805	3.3	5,247	2.5	427
LADY GLADYS		1.0	-	-	1,858	1.9	190	2.4	2,048	1.9	125
С	Open Pit	0.5	116	1.8	2,694	1.8	183	3.0	2,993	1.9	183
RIVERINA AREA Under	ground	2.0	-	-	226	5.7	502	6.1	728	5.9	139
	TOTAL		116	1.8	2,843	1.8	685	5.3	3,721	2.7	322
0	pen Pit	0.5					523	1.8	523	1.8	30
	rground	2.0					122	3.3	122	3.3	13
	TOTAL						645	2.1	645	2.1	43
FOREHAND		1.0	_	_	386	1.7	436	1.9	822	1.8	48
SILVER TONGUE		1.0	_	-	155	2.7	19	1.3	174	2.5	14
SUNRAYSIA		1.0	_	-	175	2.1	318	2.0	493	2.0	32
Riverina-Mulline Subto	otal	1.0	116	1.8	5,494	1.9	2,293	3.0	7,903	2.3	583
	Open Pit		-	-	1,252	3.4	128	3.3	1,380	3.4	150
	rground	0.5		-	438	3.7	698	3.8	1,136	3.7	136
SAND KING OHDER	TOTAL		-	-							286
		2.0	-		1,690	3.5	826	3.7	2,516	3.5	
	Open Pit	0.5	-	-	1,460	3.4	17	3.5	1,477	3.4	160
MISSOURI Under	ground	0.5	-	-	364	3.4	258	3.4	622	3.4	68
	TOTAL	2.0	-	-	1,824	3.4	275	3.4	2,099	3.4	227
PALMERSTON / CAMPERE	DOWN	1.0	-	-	118	2.3	174	2.4	292	2.4	23
BEWICK MOREING		1.0	-	-	-	-	50	2.3	50	2.3	4
BLACK RABBIT		1.0	-	-	-	-	434	3.5	434	3.5	49
THIEL WELL			-	-	-	-	18	6.0	18	6.0	3
Siberia Subtotal			-	-	3,632	3.4	1,777	3.5	5,409	3.4	592
	Open Pit	0.5	-	-	241	3.7	28	1.6	269	3.5	30
Callion Under	rground	2.0	-	-	255	6.0	156	5.5	411	5.8	77
	TOTAL		-	-	496	4.9	184	4.9	680	4.9	107
Callion Subtotal			-	-	496	4.9	184	4.9	680	4.9	107
FEDERAL FLAG		1.0	32	2	112	1.8	238	2.5	382	2.3	28
SALMON GUMS		1.0	-	-	199	2.8	108	2.9	307	2.8	28
WALHALLA		1.0	-	-	448	1.8	216	1.4	664	1.7	36
WALHALLA NORTH		1.0	-	-	94	2.4	13	3.0	107	2.5	9
MT BANJO		1.0	-	-	109	2.3	126	1.4	235	1.8	14
MACEDON		1.0	-	-	-	-	186	1.8	186	1.8	11
Walhalla Subtotal			32	2.0	962	2.1	887	2.0	1,881	2.1	125
IGUANA		1.0	-	-	690	2.1	2,032	2.0	2,722	2.0	175
LIZARD		1.0	106	4	75	3.7	13	2.8	194	3.8	24
Lady Ida Subtotal			106	4.0	765	2.3	2,045	2.0	2,916	2.1	199
Davyhurst Total			300	2.7	15,800	2.5	8,000	2.8	24,000	2.6	2,030
BALDOCK		-	-	-	136	18.6	0	0.0	136	18.6	81
METEOR		-	-	-	-	-	143	9.3	143	9.3	43
WHINNEN		-	-	-	-	-	39	13.3	39	13.3	17
Mount Ida Total			-	-	140	18.6	180	10.2	320	13.8	140
Combined Total			300	2.7	15,900	2.6	8,200	3.0	24,300	2.8	2,170

<sup>1.</sup> The Missouri, Sand King, Riverina, Waihi, Callion & Golden Eagle Mineral Resources have been updated in accordance with all relevant aspects of the JORC code 2012, and initially released to the market on 15 December 2016 & 26 May 2020 (Missouri), 3 January 2017 & 26 May 2020 (Sand King), 2 December 2019 & 26 May 2020 (Riverina), 4 February 2020 (Waihi), 15 May 2020 & 29 June 2020 (Callion) & 8 April 2020 (Golden Eagle).



- 2. All Mineral Resources listed above, with the exception of the Missouri, Sand King, Riverina, Waihi, Callion & Golden Eagle Mineral Resources, were prepared previously and first disclosed under the JORC Code 2004 (refer Swan Gold Mining Limited Prospectus released to the market on 13 February 2013). These Mineral Resources have not been updated in accordance with JORC Code 2012 on the basis that the information has not materially changed since it was first reported.
- 3. The Riverina, Waihi, Sand King, Missouri and Callion Open Pit Mineral Resource Estimates are reported within a A\$2,400/oz pit shell above 0.5g/t. The Riverina, Waihi, Sand King, Missouri, Callion and Golden Eagle Underground Mineral Resource Estimates are reported from material outside a A\$2,400 pit shell and above 2.0 g/t.
- 4. The values in the above table have been rounded.

#### Ore Reserve Table

PROJECT	PROVED		PROBABLE		TOTAL MATERIAL			
	('000t)	(g/t Au)	('000t)	(g/t Au)	('000t)	(g/t Au)	('000oz.)	
Sand King	-	-	1,300	2.6	1,300	2.6	110	
Missouri	-	-	1,500	2.6	1,500	2.6	130	
Riverina Open Pit	-	-	1,400	1.8	1,400	1.8	81	
Golden Eagle	-	-	130	3.8	130	3.8	16	
Waihi	-	-	1,500	2.3	1,500	2.3	110	
Callion	-	-	240	2.6	240	2.6	21	
TOTAL	-	-	6,100	2.4	6,100	2.4	460	

#### Notes:

- 1. The table contains rounding adjustments to two significant figures and does not total exactly.
- 2. This Ore Reserve was estimated from practical mining envelopes and the application of modifying factors for mining dilution and ore loss.
- 3. For the open pit Ore Reserve dilution skins were applied to the undiluted LUC Mineral Resource estimate at zero grade. The in-pit global dilution is estimated to be 29% at Sand King, 43% at Missouri, 22% at Riverina, 13% at Waihi and 23% at Callion all of which were applied at zero grade. The lower dilution at Riverina, Waihi and Callion reflecting the softer lode boundary and allows for inherent dilution within the lode wireframe. All Inferred Mineral Resources were considered as waste at zero grade.
- 4. The Open Pit Ore Reserve was estimated using incremental cut-off grades specific to location and weathering classification. They range from 0.54 g/t to 0.69 g/t Au and are based on a price of A\$2100 per ounce and include ore transport, processing, site overheads and selling costs and allow for process recovery specific to the location and domain and which range from 85% (Sand King fresh ore) to 95%.
- 5. Approximately 100,000 t at 1.8 g/t at Riverina was downgraded from Proved to Probable due to uncertainty at the time surrounding metallurgical recovery. Subsequent test work estimated the Riverina recoveries to be 90.1%, 97.6% and 94.3% for oxide, transition and fresh, respectively.
- 6. The underground Ore Reserve was estimated from practical mining envelopes derived from expanded wireframes to allow for unplanned dilution. A miscellaneous unplanned dilution factor of 5% at zero grade was also included. The global dilution factor was estimated to be 32% with an average grade of 0.77 g/t Au.
- 7. The underground Ore Reserve was estimated using stoping cut-off of 2.7 g/t Au which allows for ore drive development, stoping and downstream costs such as ore haulage, processing, site overheads and selling costs. An incremental cut-off grade of 0.7 g/t Au was applied to ore drive development and considers downstream costs only. Cut-off grades were derived from a base price of A\$2100 per ounce and allow for an assumed process recovery of 92%. Subsequent test work estimated the Golden Eagle fresh recovery to be 90.6%.

### JORC CODE, 2012 EDITION - TABLE 1 REPORT TEMPLATE

### Section 1 Sampling Techniques and Data

Information for historical (Pre Ora Banda Mining Limited from 1996 and 2001) drilling and sampling has been extensively viewed and validated where possible. Information pertaining to historical QAQC procedures and data is incomplete but of a sufficient quality and detail to allow drilling and assay data to be used for resource estimations. Further, Ora Banda Mining Limited has undertaken extensive infill and confirmation drilling which confirm historical drill results. Sections 1 and 2 describe the work undertaken by Ora Banda Mining Limited and only refer to historical information where appropriate and/or available.

Criteria	JORC Code explanation	Commentary
Sampling techniques	<ul> <li>Nature and quality of sampling (eg cut channels, random chips, or specific specialised industry standard measurement tools appropriate to the minerals under investigation, such as down hole gamma sondes, or handheld XRF instruments, etc). These examples should not be taken as limiting the broad meaning of sampling.</li> <li>Include reference to measures taken to ensure sample representivity and the appropriate calibration of any measurement tools or systems used.</li> <li>Aspects of the determination of mineralisation that are Material to the Public Report.</li> <li>In cases where 'industry standard' work has been done this would be relatively simple (eg 'reverse circulation drilling was used to obtain 1 m samples from which 3 kg was pulverised to produce a 30 g charge for fire assay'). In other cases more explanation may be required, such as where there is coarse gold that has inherent sampling problems. Unusual commodities or mineralisation types (eg submarine nodules) may warrant disclosure of detailed information.</li> </ul>	<ul> <li>Croesus Mining N.L; All samples were dried, crushed and split to obtain a sample less than 3.5kg, and finely pulverised prior to a 50gm charge being collected for analysis by fire assay.</li> <li>Monarch Gold Mining Company Ltd; Industry standard work. RC samples collected and sent to certified laboratories for crushing, pulverising and assay by fire assay (RC) and aqua regia (RAB).</li> <li>Pancontinental Mining Ltd; Samples (&gt;2kg) were crushed to 1mm, 1kg split taken and pulverised to 90% minus 20 mesh from which a 50gm aliquot was taken for assay by aqua regia or fire assay.</li> <li>Consolidated Gold NL/OPPL(Davyhurst Project PTY. LTD.); Industry standard work, RAB samples crushed, pulverised and 50g charge taken for fire assay.</li> <li>Riverina Resources Pty Ltd; Industry standard work. RAB samples taken every metre, composited to 4m using a spear. Samples crushed, pulverised and 50g charge taken for fire assay. RC four metre composite samples were re-sampled over 1m intervals using a riffle splitter and also sent to Kalgoorlie Assay Laboratory for gold analysis by 50g fire assay.</li> <li>Barra Resources Ltd; Industry standard work. The entirety of each hole was sampled. Each RC and RAB hole was initially sampled by 4m composites using a spear or scoop. To obtain a representative sample, the entire 1m sample was split using a riffle splitter into a calico bag. Whole diamond core samples for ore zones were sampled. Entire samples were pulverised before splitting and a 50g charge taken for fire assay.</li> <li>Carpentaria Exploration Company Pty Ltd; Samples were collected over 1m intervals. 1m, 2m and 4m composite samples taken depending on the rock type. Composite samples were collected using a sample spear. About 2kg samples were despatched for analysis. Samples crushed, pulverised and a 50g charge taken for fire assay.</li> <li>Malanti Pty Ltd; Industry standard work. In samples were collected via a cyclone and passed through a triple splitter giving a 12.5% spl</li></ul>

Criteria	JORC Code explanation	Commentary
		were dispatched to the lab, crushed to a nominal 3mm, split to 500 grams and analysed by Photon Assay method at MinAnalytical in Kalgoorlie. 4m composite samples with gold values greater than 0.2 g/t Au were re-sampled as 1m split samples and submitted to the lab for Photon Assay analysis. Half-core samples, cut by automated core saw. Core sample intervals selected by geologist and defined by geological boundaries. Samples are crushed, pulverized and a 40g charge is analysed by Fire Assay
Drilling techniques	Drill type (eg core, reverse circulation, open-hole hammer, rotary air blast, auger, Bangka, sonic, etc) and details (eg core diameter, triple or standard tube, depth of diamond tails, face-sampling bit or other type, whether core is oriented and if so, by what method, etc).	<ul> <li>Croesus Mining N.L; Auger samples were drilled by Prodrill Pty Ltd using Toyota mounted auger rig. RAB holes were drilled by either Kennedy, or Arronika or Challenge Drilling of Kalgoorlie. Challenge drilling employed a custom built RAB/AC rig. RC holes were drilled by Ausdrill Pty Ltd and diamond holes were drilled by Sandersons. Core was oriented.</li> <li>Monarch Gold Mining Company Ltd; Aircore and RAB holes were drilled by Challenge Drilling. All RC holes were drilled by Kennedy Drilling Contractors with 5<sup>1/2*</sup> hammer.</li> <li>Pancontinental Mining Ltd; Drilling was undertaken by Davies Drillling of Kalgoorlie using a Schramn T64 rig.</li> <li>Consolidated Gold N.L/DPPL; Auger samples were collected using a power auger fitted to a 4WD vehicle. RAB drilling was undertaken by Bostech Drilling Pty Ltd.</li> <li>Riverina Resources Pty Ltd; RC holes drilled with 5<sup>1/4*</sup> hammer. Unknown diamond core diameter.</li> <li>Barra Resources Ltd; Holes were drilled by Resource Drilling Pty Ltd using a Schramm 450 drill rig.</li> <li>Carpentaria Exploration Company Pty Ltd; RC drilling by Robinson contractors. Face sampling hammer used.</li> <li>Malanti Pty Ltd; Holes were drilled by Redmond Drilling of Kalgoorlie using a truck mounted Schramm rig with a compressor rated at 900 cfm 350 psi.</li> <li>Riverina Gold Mines NL; Vacuum holes were drilled by G &amp; B Drilling using a Toyota Landcruiser mounted Edsom vacuum rig fitted with a 2 inch (5.08cm) diameter blade. RAB holes were drilled by PJ and RM Kennedy using a Hydro RAB 50 drill rig mounted on a 4 wheel Hino truck with 600 cfm/200 PSI air capacity. A 51/4 inch hammer and blade were used. RC holes were drilled by either Civil Resources Ltd using an Ingersoll Rand T4W heavy duty percussion rig fitted with a 900 cfm at 350 PSI air compressor and a 51/4 inch (13,34cm diameter) RC hollow hammer or by Swick Drilling using an Ingersoll Rand TH 60 reverse circulation drill rig with 750 cfm/350 PSI air capacity and a 51/4 inch RC</li></ul>
Drill sample recovery	<ul> <li>Method of recording and assessing core and chip sample recoveries and results assessed.</li> <li>Measures taken to maximise sample recovery and ensure representative nature of the samples.</li> <li>Whether a relationship exists between sample recovery and grade and whether sample bias may have occurred due to preferential loss/gain of fine/coarse material.</li> </ul>	<ul> <li>Auger, RAB and RC drill recoveries were not recoded by Croesus Mining N.L, Monarch Gold Mining Company Ltd, Pancontinental Mining Ltd, Consolidated Gold N.L/DPPL, Riverina Resources Pty Ltd, Barra Resources Ltd, Carpentaria Exploration Company Pty Ltd, Malanti Pty Ltd, Riverina Gold Mines NL or Riverina Gold Mines NL. However Monarch, in a Riverina resource report state that "Good recoveries for RMRC series RC drilling were observed. Minor water was encountered in 27 of the RMRC series drill holes"</li> <li>Diamond Core recoveries are very high due to the competent ground. Any core recovery issues are noted on core blocks and logged.</li> <li>OBM - Diamond drill recoveries are recorded as a percentage calculated from measured core against downhole drilled intervals (core blocks).</li> <li>There is no known relationship between sample recovery and grade.</li> </ul>
Logging	<ul> <li>Whether core and chip samples have been geologically and geotechnically logged to a level of detail to support appropriate Mineral Resource estimation, mining studies and metallurgical studies.</li> <li>Whether logging is qualitative or quantitative in nature. Core (or costean, channel, etc) photography.</li> <li>The total length and percentage of the relevant</li> </ul>	<ul> <li>Croesus Mining N.L; RAB drill logs were recorded both on paper and later electronically by a Casiopia datalogger. Diamond core was geologically, geotechnically and magnetic susceptibility logged. Qualitative: alteration, colour, contact, grainsize, joint, matrix, texture, rocktype, mineral, structure, sulphide, percent sulphide, vein type, percent vein, weathering. Quantitative; percent sulphide, percent vein. Diamond core was photographed.</li> <li>Monarch Gold Mining Company Ltd; Qualitative: lithology, mineralisation code, alteration, vein code, sulphide code. Quantitative; percent mineralisation, alteration intensity, percent vein, percent sulphide.</li> <li>Pancontinental Mining Ltd; All drill data was recorded on computer forms and the lithological descriptions were produced by Control</li> </ul>

Criteria	JORC Code explanation	Commentary
	intersections logged.	Data' Bordata program. Qualitative: colour, weathering, minerals, grainsize, rock, structure, alteration. Quantitative: alteration intensity.  Consolidated Gold N.L/DPPL; Holes were logged at 1m intervals using a standard logging sheet directly onto a palmtop logger. Qualitative: colour, weathering, minerals, grainsize, rock, structure, alteration. Quantitative: alteration intensity.  Riverina Resources Pty Ltd; Qualitative: lithology, minerals, oxidation, colour, grain, texture, texture intensity, alteration, sulphide, comments. Quantitative: alteration intensity, percent sulphide, percent quartz veins.  Barra Resources Ltd; Each meter from all Rc drill holes was washed, sieved and collected in chip trays and stored at the Barminco First Hit Mine office. These rock chips were geologically logged using the Barminco Pty Ltd geological logging codes. This data was manually recorded on logging sheets or captured digitally using a HP Jornada hand held computer utilising the Micromine Field Marshall program and entered into a digital database at the Barminco First Hit Mine office. Each diamond drill holes was recovered according to the driller's core blocks and metre marked. The core was logged to the centimetre, and samples were marked up accordingly. The core was geologically logged using the Barminco Pty Ltd geological logging codes. This data was manually recorded on logging sheets in the field and entered into a digital database at the Barminco First Hit Mine office. Qualitative: qualifier, lithology, mineralisation, alteration, grain size, texture, colour, oxidation. Quantitative: percentage of quartz and sulphide. Core was photographed.  Carpentaria Exploration Company Pty Ltd; Qualitative: description. Quantitative: percent quartz. logged on a metre basis.  Riverina Gold Mines NL; Qualitative for Vacuum holes: percent quartz. Logged on a metre basis.  Riverina Gold Mines NL; Qualitative for Vacuum holes: percent quartz. logged on a metre basis.  Riverina Gold Mines NL; Qualitative for Vacuum holes; percent
Sub- sampling techniques and sample preparation	<ul> <li>If core, whether cut or sawn and whether quarter, half or all core taken.</li> <li>If non-core, whether riffled, tube sampled, rotary split, etc and whether sampled wet or dry.</li> <li>For all sample types, the nature, quality and appropriateness of the sample preparation technique.</li> <li>Quality control procedures adopted for all subsampling stages to maximise representivity of samples.</li> <li>Measures taken to ensure that the sampling is representative of the in situ material collected, including for instance results for field duplicate/second-half sampling.</li> <li>Whether sample sizes are appropriate to the grain size of the material being sampled.</li> </ul>	<ul> <li>Croesus Mining N.L; Auger samples were taken from an average depth of 1.5m to 2m. RAB and Aircore samples were collected in buckets below a free standing cyclone and laid out at 1m intervals in rows of tens adjacent to the drill collar. Composite analytical samples (~3.5kg) were initially collected over 5m intervals for each hole and a 1m bottom of hole analytical sample. Analytical composite samples were formed by taking a representative scoop through each 1m drill sample. RC drill samples were collected in large plastic retention bags below a freestanding cyclone at 1m intervals, with analytical samples initially formed by composite sampling over 5m intervals. Where samples were dry, analytical composites were formed by spear sampling, using a 50mm diameter plastic pipe pushed through the drill cuttings in the sample retention bag to the base of the bag. The pipe is removed carefully with the contents of the pipe containing a representation of the retained metre. Wet RC drill samples where thoroughly mixed in the sample retention bag and 'scoop' sampled to form a 5m composite sample. HQ diamond core was cut into halves and sampled on geological boundaries, to a minimum of 20cm samples or on a metre basis on site. The diamond core was cut using a diamond saw, with half core being submitted to the laboratory for analysis and the other stored. Field samples were taken for RAB, RC and diamond core samples at a rate of 1 in 20. Composite analytical samples returning values greater than 0.1 g/t Au were re-sampled at 1m intervals.</li> <li>Monarch Gold Mining Company Ltd; Drill hole samples were collected at 4m and 3m composite intervals. All samples at ALS Kalgoorlie were sorted, dried, split via a riffle splitter using the standard splitting procedure laboratory Method Code SPL-21, pulverised in a ring mill using a standard low chrome steel ring set to &gt;85% passing 75 micron. If sample was &gt;3 kg it was split prior to pulverising and the remainder retained or discarded. A 250g representative split</li></ul>

Criteria	JORC Code explanation	Commentary
		wibrating disc, was split into a 200-300g subsample and the residue sample stored. A 40grm charge was taken for analysis. Composite samples returning anomalous value's were sampled at 1m intervols using a xcoop. For both RC and RAB drilling a duplicate sample was collected at every 25th sample.  Pancontinental Mining Ltd; RC samples were collected in plastic bags directly from the cyclone at 1m intervals, split twice through a sample splitting brid a ½tag sample for analysis. Samples were crushed to 1mm, 1½ split taken and pulverised to 90% minus 20 mesh from which a 50gm aliquot was taken. Field samples were taken at a rate of 1 in 10 and results show a good correlation with the original values. Samples sent to 565 were dired, jaw and roll crushed, split and pulverised in a chromium steel mill.  Consolidated Gold NL/DPPIL Auger samples were collected at a nominal depth of 1.5m or blade refusal. Approximately 200gm of material was placed into pre-numbered paper geochemical bags. Sample numbers were entered into a datalogger linked to the 679 unit to ensure accuracy. RAB samples were collected at an intervals and used to create a 4m composite sample. Samples were oven dried, pulverised in a single stage grinding bowl until about 90% of the material passed 75 micron. A 50gm split sample was taken for analysis. Composite samples returning values greater than 0.19 Au grit were sampled at 1m intervals.  Riverina Resources Pty Ltd; Auger soil samples were collected from a depth of 1.8m or blade refusal. RAB and RC 4m composites were taken using a sample spear. Samples were dired, crushed, split, pulverised and a 50gm charge taken. Composite samples returning anomalous gold values were sampled at 1m intervals. To depth a cyclone into a large green plastic bag and lined up in rows near the hole in rows of 20. The entirety of each hole was sample spear.  Bar a Resources title, every mere of the drilling was collected through a cyclone into a large green plastic bag and lained up in rows near the hole in rows of 20. The

Criteria	JORC Code explanation	Commentary
		grams and analysed by Photon Assay method at MinAnalytical in Kalgoorlie. 4m composite samples with gold values greater than 0.2 g/t Au were re-sampled as 1m split samples and submitted to the lab for Photon Assay analysis. Field duplicates, blanks and standards were submitted for QAQC analysis.  Repeat assays were undertaken on pulp samples at the discretion of the laboratory.
Quality of assay data and laboratory tests	<ul> <li>The nature, quality and appropriateness of the assaying and laboratory procedures used and whether the technique is considered partial or total.</li> <li>For geophysical tools, spectrometers, handheld XRF instruments, etc, the parameters used in determining the analysis including instrument make and model, reading times, calibrations factors applied and their derivation, etc.</li> <li>Nature of quality control procedures adopted (eg standards, blanks, duplicates, external laboratory checks) and whether acceptable levels of accuracy (ie lack of bias) and precision have been established.</li> </ul>	<ul> <li>Croesus Mining N.L; Auger samples were sent to Ultratrace Laboratories, Perth, to be assayed for gold using the Aqua Regia method with a detection limit of 1ppb. RAB, aircore, RC and diamond samples were sent to Ultratrace Laboratories in Perth to be analysed for gold using Fire assay/(10°P Optical Spectrometry. Diamond core check samples were analysed at Genalysis of Perth. Some diamond core samples were also analysed for platinum and palladium by fire assay.</li> <li>Monarch Gold Mining Company Ltd; RC samples were sent to ALS Kalgoorile to be analysed gold by fire assay (lab code Au-AA26). This was completed using a 50gmr sample charge that was fused with a lead concentrate using the laboratory digestion method FA-Fusion and digested and analysed by Atomic Absorption Spectroscopy against matrix matched standard. RC samples were also sent to Ultra Trace Pty Ltd, Canning Vale Western Australia for gold analysis by lead collection fire assay. Samples were also analysed for palladium and platinum. The Quality control at ALS involved 84 pot fire assay system. The number and position of quality control blanks, laboratory standards and repeats were determined by the batch size. Three repeat samples were generally at position 10, 30, 50 of a batch and the control blanks (one blank) at the start of a batch of 84 samples. The laboratory standards were inserted randomly and usually two certified internal standards were analysed with a batch, but it was at the discretion of the frun builder* at oh how many standards to add to the batch and where to place them in the run. OAQCA tiller Tarcae Pty Ltd was undersident for every 27th sample. At random, two repeat samples were chosen, one laboratory standard was inserted and one check sample was taken. The check sample was chosen if the first pass of fire assay shows anomalous value.</li> <li>Pancontinental Mining Ltd; Samples were sent to Genalysis Laboratory Services Pty Ltd in Perth to be analysed for gold with a detection limit of 0.01 ppm. They were</li></ul>

Criteria	JORC Code explanation	Commentary
		fire with an AAS finish to a detection limit of 0.01ppm Au. Some drill hole samples were analysed for gold (Fire assay/ICP Optical Spectrometry) by Ultratrace Laboratories in Perth.  Carpentaria Exploration Company Pty Ltd; Samples were sent to Australian Assay Laboratories Group in Leonora to be analysed for gold with a detection limit of 0.01 g/t Au by fire assay. Repeat assays undertaken for about 1 sample in 20. Field duplicates and standards routinely submitted with assay batches.  Malanti Pty Ltd; RC samples from RRC1 to RRC7 holes were sent to Aminya Laboratories Pty Ltd, Ballarat, Victoria, to be analysed for gold by fire assay with a detection limit of 0.01 g/t Au. RC samples from holes RRC8 to RRC12 submitted to Minesite Reference Laboratories, Wangara, Western Australia to be analysed for gold by Fire Assay of 50g charge (code FAS0) with a 0.01ppm lower detection limit. About 1 in 20 assays was either a repeat or duplicate.  Riverina Gold Mines NL; RC samples from holes RV110 to RV164 and vacuum hole samples were sent to Leonora Laverton Assay Laboratory Pty Ltd, Leonora, to be analysed for gold. The charge was dissolved in aqua-regia/solvent digest with a double ketone backwash and then assayed using AAS techniques with a detection limit of 0.01ppm. RC samples from holes RVV126 to RVV204 and RAB composite samples were sent to Multilab Pty Ltd in Kalgoorile to be analysed for gold. The Sogrm samples were digested in aqua-regia and assayed by AAS techniques with a detection limit of 0.01ppm. Other RC samples were sent to Miniab in Perth to be analysed for gold using the aqua regia digest and AAS finish. For vacuum and RAB samples, about 1 in 10 assays was a repeat. For RC holes from RV110 to RV164 and vacuum holes, at least 10 percent of a bulk order was repeated as a laboratory duplicate for quality control.  Riverina Gold NL; RAB samples were analysed for gold silver, arsenic, lead, zinc, copper and nickel. RC samples were despatched to Genalysis to be analysed for gold by Aqua Regia/ AAS method. Di
Verification of sampling and assaying	<ul> <li>The verification of significant intersections by either independent or alternative company personnel.</li> <li>The use of twinned holes.</li> <li>Documentation of primary data, data entry procedures, data verification, data storage (physical and electronic) protocols.</li> <li>Discuss any adjustment to assay data.</li> </ul>	<ul> <li>Holes are not deliberately twinned.</li> <li>OBM - Geological and sample data logged directly into field computer at the drill rig or core yard using Field Marshall or Geobank Mobile. Data is transferred to Perth via email and imported into Geobank SQL database by the database administrator (DBA). Assay files are received in .csv format and loaded directly into the database by the DBA. Hardcopy and/or digital copies of data are kept for reference if necessary.</li> <li>Monarch Gold Mining Company Ltd; Geological and sample data was logged digitally and .csv or .xls files imported into Datashed SQL database with in-built validation. Samples bags were put into numbered plastic bags and then cable tied. Samples collected daily from site by laboratory.</li> </ul>

Criteria	JORC Code explanation	Commentary
		Data entry, verification and storage protocols for remaining operators is unknown.
		No adjustments have been made to assay data.
Location of data points	<ul> <li>Accuracy and quality of surveys used to locate drill holes (collar and down-hole surveys), trenches, mine workings and other locations used in Mineral Resource estimation.</li> <li>Specification of the grid system used.</li> <li>Quality and adequacy of topographic control.</li> </ul>	<ul> <li>Croesus Mining N.L; All drilling was located using a Trimble/Omnistar DGPS with an accuracy of plus or minus 1m. Down hole surveys were either as planned or taken using electronic multi shot camera. The gird system used is AGD 1984 AMG Zone 51.</li> <li>Monarch Gold Mining Company Ltd; The collar co-ordinates of aircore and RAB holes and RC holes RMRC001 to RMRC085 were surveyed using GPS. The co-ordinates of holes RMRC086 to RMRC177 were surveyed using the RTKGPS. All surveying was undertaken by staff of Monarch Gold Mining Company Ltd. Down hole surveys were undertaken every 5m by Ausmine using electronic multi-shot (EMS). The gird system used is GDA94 MGA Zone 51.</li> <li>Pancontinental Mining Ltd; RC drilling at Mulwarrie was surveyed by McGay Surveys. The grid system used is AMG Zone 51. RAB drilling at Riverina South – holes drilled on local Riverina grid and transformed to MGAa using 2 point transformation. Holes were not routinely downhole surveyed.</li> <li>Consolidated Gold N.L/DPPL; Auger holes located on AMG grid.Some RAB holes were drilled on an AMG grid installed by Kingston Surveys Pty Ltd of Kalgoorlie. Each 40m grid peg had an accurate (plus or minus 10 cm) northing, easting and elevation position. Other RAB holes drilled on local grid. Holes located using compass and hip chain from surveyed baselines. The grid system used is AMG Zone 51. RAB holes not down hole surveyed</li> <li>Riverina Resources Pty Ltd; Collar co-ordinates were surveyed using a DGPS. Collar azimuth and inclination were recorded. Drill hole collar data was collected by the first lift mine surveyor and down hole data was collected by electronic multishot. The gird system used is AGD 1984 AMG Zone 51.</li> <li>Barra Resources Ltd; Collar co-ordinates were transferred to the AMG and MGA grids using a 2-point transformation.</li> <li>Carpentaria Exploration Company Pty Ltd; A local Riverina South grid was employed to record collar coordinates. Holes were not downhole surveye. Local co-ordina</li></ul>
Data spacing and distribution	<ul> <li>Data spacing for reporting of Exploration Results.</li> <li>Whether the data spacing and distribution is sufficient to establish the degree of geological and grade continuity appropriate for the Mineral Resource and Ore Reserve estimation procedure(s) and classifications applied.</li> <li>Whether sample compositing has been applied.</li> </ul>	<ul> <li>Exploration results are reported for single holes only.</li> <li>Drill hole spacing is adequate for the current resources reported externally. (Examples are discussed below)</li> <li>Croesus Mining N.L; Auger samples were collected to infill a 250m x 100m grid, Riverina South RAB samples were collected to infill a 400m x 80m grid and Sunraysia RC drilling was completed on a 40m x 200m grid.</li> <li>Monarch Gold Mining Company Ltd; RAB holes were drilled on 200m x 40m grids and RC holes were drilled on a 20m x 20m and 40m x 20m grids.</li> <li>Riverina Resources Pty Ltd; Auger soil sampling program was taken over 50m x 50m, 50m x 100m and 50m x 200m spaced grids, Silver</li> </ul>

Criteria	JORC Code explanation	Commentary	
		<ul> <li>Tongue RAB and RC holes were drilled on 25m x 25m, 25m x 50m and 50mx 50m spaced grids and Corporate James RAB holes were drilled on 50m x 100m and 25m x 100m spaced grids.</li> <li>Barra Resources Ltd; Auger soil sampling program was taken over 50m x 50m, 50m x 100m and 50m x 200m spaced grids, Silver Tongue RAB and RC holes were drilled on 25m x 25m, 25m x 50m and 50m x 50m spaced grids, Corporate James RAB holes were drilled on 50m x 100m and 25m x 100m spaced grids, Forehand RAB and RC holes were drilled on 50m x 100m, 50m x 50m or 25m x 50m spaced grids and Cactus RC holes were drilled on 10m x 10m, 20m x 20m and 40m x50m spaced grids.</li> <li>Drill intercepts are length weighted, 0.5g/t lower cut-off, not top-cut, maximum 2m internal dilution.</li> </ul>	
Orientation of data in relation to geological structure	<ul> <li>Whether the orientation of sampling achieves unbiased sampling of possible structures and the extent to which this is known, considering the deposit type.</li> <li>If the relationship between the drilling orientation and the orientation of key mineralised structures is considered to have introduced a sampling bias, this should be assessed and reported if material.</li> </ul>	<ul> <li>Drilling was oriented at 90° to the strike of mineralisation and inclined at 60°. Examples are discussed below.</li> <li>Croesus Mining N.L; Holes were either vertical or inclined at 60° and oriented towards the west.</li> <li>Monarch Gold Mining Company Ltd; Holes were inclined at 60° and oriented towards the west.</li> <li>Consolidated Gold N.L/DPPL; Holes were inclined at 60° and oriented towards either the west or east.</li> <li>Riverina Resources Pty Ltd; Holes were inclined at 60° and oriented towards either the west or east.</li> <li>Barra Resources Ltd; Holes were either vertical or inclined at 60° and oriented towards the west.</li> <li>Carpentaria Exploration Company Pty Ltd; Holes were inclined at 60° and oriented towards either the west or east.</li> <li>Malanti Pty Ltd; Holes were inclined at 60° and oriented towards either the west or east.</li> <li>Riverina Gold Mines NL; Vacuum holes from RVV1 to RVV69 and from RVV126 to RVV204 were drilled vertically. Vacuum holes from RVV70 to RVV125 were inclined at 60° and oriented either east or west. RAB and RC holes were inclined at 60° and oriented either east or west.</li> <li>Riverina Gold NL; RC holes were inclined at 60° and oriented either east or west.</li> <li>OBM – RC drilling is predominately inclined at between -50 and -60 degrees towards the west. Drilling inclined to the east is only done when lodes are deemed to be vertical or if local landforms prevent access.</li> </ul>	
Sample security	The measures taken to ensure sample security.	<ul> <li>Unknown for all drilling except for the following;</li> <li>Barra Resources Ltd. Samples received at the laboratory were logged in ALS Chemex's unique sample tracking system. A barcode was attached to the original sample bag. The label was then scanned and the weight of sample recorded together with information such as date, time, equipment used and operator name.</li> <li>Monarch; Sample calicos were put into numbered plastic bags and cable tied. Any samples that going to SGS were collected daily by the lab. Samples sent to ALS were placed into sample crates and sent via courier on a weekly basis.</li> <li>OBM - Samples were bagged, tied and stored in a secure yard on site. Once submitted to the laboratories they are stored in cages within a secure fenced compound. Samples are tracked through the laboratory via their LIMS.</li> </ul>	
Audits or reviews	The results of any audits or reviews of sampling techniques and data.	OBM has reviewed historic digital data and compared it to hardcopy and digital (Wamex) records.	

## Section 2 Reporting of Exploration Results

(Criteria listed in the preceding section also apply to this section.)

Criteria	JO	RC Code explanation	Commentary				
Mineral tenement and land tenure status		Type, reference name/number, location and ownership including agreements or material issues with third parties such as joint ventures, partnerships, overriding royalties, native title interests, historical sites, wilderness or national park and environmental settings. The security of the tenure held at the time of reporting along with any known impediments to obtaining a licence to operate in the area.	•	M30/256  Carnegie Gold There are no	<u> </u>	AGREEMENTS  ed subsidiary of OBM. title issues. btaining a licence to operate in the area.	
Exploration done by other parties	•	Acknowledgment and appraisal of exploration by other parties.	•	٠	• , ,	and methods as stated in the database an to industry standards of the time.	d confirmed from Wamex reports and hard copy
Geology	•	Deposit type, geological setting and style of mineralisation.	•	cross-cut by n has been affe orientations. Contemporan Gold minerali ultramafics m	arrow pegmatite dykes. T cted by upper greenschist All rock units exhibit strain deous strike faults and late sation is hosted by quartz ay also contain gold mine	he local stratigraphy strikes roughly N-S wi to lower amphibolite grade metamorphism n via zones of foliation, with strongly sheard stage faults have dislocated the stratigrap -sulphide and quartz-Fe oxide veining prim	ta-basalts, meta-sediments and ultramafics, rarely th primarily steep east to sub-vertical dips. The area m with many minerals exhibiting strong preferred ed zones more common in ultramafic lithologies. hy and hence, mineralisation arily in the metabasalts. Metasediments and abundant. Gold mineralisation is also seen in silica-
Drill hole Information	•	A summary of all information material to the understanding of the exploration results including a tabulation of the following information for all Material drill holes:	•	See list of dril	l intercepts.		
Data aggregation methods	•	In reporting Exploration Results, weighting averaging techniques, maximum and/or minimum grade truncations (eg cutting of high grades) and cut-off grades are usually Material and should be stated.	•		s are length weighted. Gr ents not reported.	ades are not top cut. Lower cut off is nomin	nally 0.5g/t. Maximum 2m internal dilution

Criteria	JORC Code explanation	Commentary
	<ul> <li>Where aggregate intercepts incorporate short lengths of high grade results and longer lengths of low grade results, the procedure used for such aggregation should be stated and some typical examples of such aggregations should be shown in detail.</li> <li>The assumptions used for any reporting of metal equivalent values should be clearly stated.</li> </ul>	
Relationship between mineralisation widths and intercept lengths	<ul> <li>These relationships are particularly important in the reporting of Exploration Results.</li> <li>If the geometry of the mineralisation with respect to the drill hole angle is known, its nature should be reported.</li> <li>If it is not known and only the down hole lengths are reported, there should be a clear statement to this effect (eg 'down hole length, true width not known').</li> </ul>	<ul> <li>Intercept widths are down hole lengths. True widths are not reported given the varying orientation of drilling and mineralisation at each deposit/prospect mentioned in the report.</li> <li>The geometry of the mineralisation at Riverina South is approx. N-S and sub vertical. Drilling is oriented perpendicular the strike of the mineralisation.</li> </ul>
Diagrams	<ul> <li>Appropriate maps and sections (with scales)         and tabulations of intercepts should be         included for any significant discovery being         reported These should include, but not be         limited to a plan view of drill hole collar         locations and appropriate sectional views.</li> </ul>	See plans and cross-sections.
Balanced reporting	Where comprehensive reporting of all Exploration Results is not practicable, representative reporting of both low and high grades and/or widths should be practiced to avoid misleading reporting of Exploration Results.	The location of drill hole intersections is shown on the plans and 2D/3D diagrams and are coloured according to grade to provide context for the highlighted intercepts
Other substantive exploration data	Other exploration data, if meaningful and material, should be reported including (but not limited to): geological observations; geophysical survey results; geochemical survey results; bulk samples – size and method of treatment; metallurgical test results; bulk density, groundwater, geotechnical and rock characteristics; potential deleterious or contaminating substances.	<ul> <li>Riverina has no known reported metallurgical issues.</li> <li>Results from previous processing have demonstrated that good gold recovery can be expected from conventional CIL processing methods.</li> <li>Recent metallurgical test work demonstrated the following gold recoveries:         <ul> <li>Oxide – 90%</li> <li>Transitional – 97%</li> <li>Fresh – 94%</li> </ul> </li> </ul>
Further work	<ul> <li>The nature and scale of planned further work         (eg tests for lateral extensions or depth         extensions or large-scale step-out drilling).</li> <li>Diagrams clearly highlighting the areas of         possible extensions, including the main         geological interpretations and future drilling         areas, provided this information is not</li> </ul>	<ul> <li>Resource modelling followed by resource estimation at Riverina South. Infill and extensional drilling at Riverina South, Forehand, Silver Tongue, Sunraysia, followed by further resource updates.</li> <li>Assessment of all regional data to develop new exploration targets.</li> </ul>

Criteria	JORC Code explanation	Commentary
	commercially sensitive.	

# Section 3 Estimation and Reporting of Mineral Resources

(Criteria listed in the preceding section also apply to this section.)

Criteria	JORC Code explanation	Commentary
Database integrity	<ul> <li>Measures taken to ensure that data has not been corrupted by, for example, transcription or keying errors, between its initial collection and its use for Mineral Resource estimation purposes.</li> <li>Data validation procedures used.</li> </ul>	<ul> <li>Data from EGL/OBM drilling captured into Field Marshall logging software. Data sent from site and imported into SQL database via DBMS. Validation checks in SQL database ensure data integrity is not compromised.</li> <li>The data is verified by company geologists before being sent to the DBA for validation or passing Geobank Software validation protocols</li> <li>Historic data has been verified by checking historical reports on the project.</li> <li>The Competent Person has undertaken a number of validation checks on the database, using Micromine software which include, but are not limited to, checks for overlapping intervals, checks for missing data/records, visual checks on drill hole locations and traces to identify any possible survey issues. No major issues were detected</li> </ul>
Site visits	<ul> <li>Comment on any site visits undertaken by the Competent Person and the outcome of those visits.</li> <li>If no site visits have been undertaken indicate why this is the case.</li> </ul>	Site visits to Riverina South not completed as yet. Several visits to Riverina have been made.
Geological interpretation	<ul> <li>Confidence in (or conversely, the uncertainty of ) the geological interpretation of the mineral deposit.</li> <li>Nature of the data used and of any assumptions made.</li> <li>The effect, if any, of alternative interpretations on Mineral Resource estimation.</li> <li>The use of geology in guiding and controlling Mineral Resource estimation.</li> <li>The factors affecting continuity both of grade and geology.</li> </ul>	<ul> <li>Mineralised structures are roughly N-S striking, sub-vertical to steeply east dipping. The main lodes at Riverina extend south into Riverina South. Minor sinistral offsets appear to offset the lodes though these have not been modelled given the wide drill spacing.</li> <li>Resource interpretations are guided by presence and intensity of veining and/or alteration noted in logging.</li> <li>Geological continuity of N-S structures is reasonably defined, although sometimes terminate abruptly, possibly due to the minor offsets caused by the E-W structures.</li> <li>Alternative interpretations have not been considered as the orientation of Riverina Main lodes is well established and mined previously</li> </ul>
Dimensions	The extent and variability of the Mineral Resource expressed as length (along strike or otherwise), plan width, and depth below surface to the upper and lower limits of the Mineral Resource.	<ul> <li>The Riverina South deposit is defined over 1000m strike length and to depths of 130m below surface.</li> <li>A southern portion is centred around the British Lion prospect and has a strike length of 560m</li> <li>The northern portion of Riverina South is the southern extension of Riverina deposit, particularly Main lodes. This northern portion of Riverina South has a strike length of approximately 200m. Between this area and British Lion is a less well drilled portion of the deposit with only minor lodes defined thus far.</li> </ul>
Estimation and modelling techniques	The nature and appropriateness of the estimation technique(s) applied and key assumptions, including treatment of extreme grade values, domaining, interpolation parameters and maximum distance of	<ul> <li>1m composite samples coded to the mineralised domains used as inputs to estimation. Only RC and diamond drilling samples used for estimation.</li> <li>Ordinary Kriging (OK) was used to estimate gold grades into a 3-dimensional block model. Estimation parameters derived from modelled semi-variograms. Micromine software was used for the estimation.</li> <li>High grade cuts up to 20g/t were applied to 1m composite data based on analysis of individual domains.</li> </ul>

Criteria	JORC Code explanation	Commentary
	extrapolation from data points. If a computer assisted estimation method was chosen include a description of computer software and parameters used.  • The availability of check estimates, previous estimates and/or mine production records and whether the Mineral Resource estimate takes appropriate account of such data.  • The assumptions made regarding recovery of by-products.  • Estimation of deleterious elements or other non-grade variables of economic significance (eg sulphur for acid mine drainage characterisation).  • In the case of block model interpolation, the block size in relation to the average sample spacing and the search employed.  • Any assumptions behind modelling of selective mining units.  • Any assumptions about correlation between variables.  • Description of how the geological interpretation was used to control the resource estimates.  • Discussion of basis for using or not using grade cutting or capping.  • The process of validation, the checking process used, the comparison of model data to drill hole data, and use of reconciliation data if available.	<ul> <li>The parent block dimensions used were 20m NS by 2m EW by 10m vertical with sub-cells of 1m by 1.0m by 0.5m. Drill hole spacing is approximately 40m between sections and 25m along section in the better drilled portions of the deposit.</li> <li>An orientated ellipsoid search was used to select data and was based on parameters derived from the variography.</li> <li>Estimation completed in 3 runs each with less restrictive search, and minimum sample parameters. The initial interpolation pass was used with a maximum range greater than the range of the principal direction of the modelled variograms. Maximum number of samples was 24, minimum was 6. A four-sector search was applied to maximise sample representivity in all directions. Range increased progressively and number of samples required reduced for each subsequent run.</li> <li>No estimation of deleterious elements was carried out. Only Au was interpolated into the block model.</li> <li>No previous resource estimates exist.</li> <li>No assumptions have been made regarding recovery of by-products.</li> <li>Selective mining units were not modelled in the Mineral Resource</li> <li>Only Au was estimated so correlation analysis was not possible</li> <li>The deposit mineralisation was constrained by wireframes constructed using a 0.5 g/t Au cut-off grade in association with logged geology, particularly the presence of quartz veining and biotite-sulphide alteration. The wireframes were applied as hard boundaries in the estimate.</li> <li>Grade capping was applied on a domain by domain basis due to the usually positively skewed grade populations</li> <li>The validation was carried out by two methods:         <ul> <li>Visual comparison of block grades with nearby drill assay results on a section by section basis.</li> <li>Statistical comparison of estimated grades and composite grades on 10m northing and 5m vertical intervals.</li> </ul> </li> </ul>
Moisture	Whether the tonnages are estimated on a dry basis or with natural moisture, and the method of determination of the moisture content.	Tonnages and grades were estimated on a dry in situ basis. No moisture values were reviewed.
Cut-off parameters	The basis of the adopted cut-off grade(s) or quality parameters applied.	The Mineral Resource has been reported at a 0.5 g/t Au cut-off based on assumptions about economic cut-off grades for open pit mining.
Mining factors or assumptions	Assumptions made regarding possible mining methods, minimum mining dimensions and internal (or, if applicable, external) mining dilution. It is always necessary as part of the process of determining reasonable prospects for eventual economic extraction to consider potential mining methods, but the assumptions made regarding mining methods and parameters when estimating Mineral Resources may not always be rigorous. Where this is the case, this should be reported with an explanation of the basis of the mining assumptions made.	<ul> <li>It is currently intended to adopt a selective open cut mining practise at the deposit.</li> <li>No mining parameters or modifying factors have been applied to the Mineral Resource.</li> </ul>

Criteria	JORC Code explanation	Commentary
Metallurgical factors or assumptions	The basis for assumptions or predictions regarding metallurgical amenability. It is always necessary as part of the process of determining reasonable prospects for eventual economic extraction to consider potential metallurgical methods, but the assumptions regarding metallurgical treatment processes and parameters made when reporting Mineral Resources may not always be rigorous. Where this is the case, this should be reported with an explanation of the basis of the metallurgical assumptions made.	<ul> <li>Metallurgical test-work at Riverina South will be completed as part of future drill programs</li> <li>Riverina deposit has no known reported metallurgical issues.</li> </ul>
Environmental factors or assumptions	Assumptions made regarding possible waste and process residue disposal options. It is always necessary as part of the process of determining reasonable prospects for eventual economic extraction to consider the potential environmental impacts of the mining and processing operation. While at this stage the determination of potential environmental impacts, particularly for a greenfields project, may not always be well advanced, the status of early consideration of these potential environmental impacts should be reported. Where these aspects have not been considered this should be reported with an explanation of the environmental assumptions made.	The area is not located in an environmentally sensitive area so there is no reason to believe that environmental approvals would restrict development of the project.
Bulk density	<ul> <li>Whether assumed or determined. If assumed, the basis for the assumptions. If determined, the method used, whether wet or dry, the frequency of the measurements, the nature, size and representativeness of the samples.</li> <li>The bulk density for bulk material must have been measured by methods that adequately account for void spaces (vugs, porosity, etc.), moisture and differences between rock and alteration zones within the deposit.</li> <li>Discuss assumptions for bulk density estimates used in the evaluation process of the different materials.</li> </ul>	<ul> <li>Bulk density determinations have not been completed at Riverina South. Values applied to Riverina South model were derived from Riverina deposit just to the north. Similar lithologies to Riverina are observed at Riverina South, mafics, ultramafics and sediments.</li> <li>Bulk density values used in the resource were 2.1t/m3, 2.5t/m3 and 2.88t/m3 for oxide, transitional and fresh mineralisation respectively.</li> <li>It is assumed there are minimal void spaces in the rocks within the Riverina deposit.</li> <li>Values applied in the Riverina South block model are similar to other known bulk densities from similar geological terrains.</li> </ul>
Classification	<ul> <li>The basis for the classification of the Mineral Resources into varying confidence categories.</li> <li>Whether appropriate account has been taken of all relevant factors (ie relative confidence in tonnage/grade estimations, reliability of input data, confidence in continuity of geology and metal values, quality, quantity and distribution</li> </ul>	<ul> <li>Mineral Resources were classified in accordance with the Australasian Code for the Reporting of Exploration Results, Mineral Resources and Ore Reserves (JORC, 2012). The classification takes account of confidence in the geological interpretation, sample density and assay QAQC. At this early stage, with generally wide spaced drilling, the entire resource is classified as inferred. There is sufficient understanding of the geology to support the current interpretation in terms of continuity.</li> <li>The Mineral Resource estimate appropriately reflects the view of the Competent Person.</li> </ul>

Criteria	JORC Code explanation	Commentary
	of the data).  • Whether the result appropriately reflects the Competent Person's view of the deposit.	
Audits or reviews	The results of any audits or reviews of Mineral Resource estimates.	The MRE has not been audited or reviewed in detail. However, personnel from CSA Global made two visits with the competent person to discuss lode interpretation options and estimaton parameters while the MRE was in progress.
Discussion of relative accuracy/ confidence	<ul> <li>Where appropriate a statement of the relative accuracy and confidence level in the Mineral Resource estimate using an approach or procedure deemed appropriate by the Competent Person. For example, the application of statistical or geostatistical procedures to quantify the relative accuracy of the resource within stated confidence limits, or, if such an approach is not deemed appropriate, a qualitative discussion of the factors that could affect the relative accuracy and confidence of the estimate.</li> <li>The statement should specify whether it relates to global or local estimates, and, if local, state the relevant tonnages, which should be relevant to technical and economic evaluation. Documentation should include assumptions made and the procedures used.</li> <li>These statements of relative accuracy and confidence of the estimate should be compared with production data, where available.</li> </ul>	<ul> <li>The Riverina Mineral Resource estimate is considered to be reported with a reasonable degree of confidence. The data quality is good, the majority of drilling having been completed recently by OBM.</li> <li>The Mineral Resource statement relates to global estimates of tonnes and grade. Confidence in the estimate allows reasonable quantification of global metal content. However, at a local scale there are risks associated with the estimation. The interpretation is considered globally robust but at a local scale variations to ore geometry could be expected.</li> <li>The deposit has not been mined.</li> <li>There is no production data.</li> </ul>